

By Laurits D. Hansen

Cover photo: Mike Breum on Crypto Valuta (8-) page 8 - Wall street. Photo: Laurids Bartling Climb Bø i Telemark series By Laurits D. Hansen 1. Edition, Mar 2021 {3}

S

4

A

ROUTE SYMBOLS

A good route wich is well worth climbing.

A very good route, one of the best on the crag.

A brilliant route, one of the best in the area.

Technical climbing requiring good balance and technique, or complex and tricky moves.

Powerfull climbing; Roofs, steep rock, low lockoffs or long moves off small holds.

Sustained climbing; either lots of hard moves or steep rock giving pumpy climbing

Fingery climbing with significant small holds on the hard section.

Slopy climbing with slopers on the hard section

Crack climbing, wide cracks or akward thrutchy moves.

Loose rock may be encountered

A small or full rack of gear is required.

CRAG SYMBOLS

Angle of the approach walk to crag with approximate time.

Approximate time the crag is in direct sun shine.

This crag is usually sheltered from wind

Takes long to dry after ra

This crag has one or more multipitch routes.

GRADE COLORS

1 4+ or below

2 5- to 6-

3 6 to 7+

4 8- and above

ALL RIGHTS RESERVED

Other than breif qoutation for use in reviews, or personal use on a climb, no part of this book may be reproduced in any form without written permission from the author. Nor should any text, images, or maps be used for commercial products without permission and acknoledgment of the author.

The symbols in the book are supplied by Rockfax. © Rockfax 1992, 2006

WALL STREET

Wall Street offers a mix of different styles and grades. Many of the routes are closely bolted, and the traditional climbs is well protected or with some bolts. Route length vary between 10 and 60 meters. Wall Street is faceing south and are guick drying, but can get really hot. Wall Street has something for most people in every grade and style. Being roadside, Wall Street is easy accesable. Firepit and benches at the craq next to the river.



CRAG INFO:





















ROUTE GRADES 1 3



2 10

Getting there:

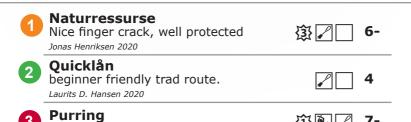
From Bø, take Seljordsvegen to Verpe, take a right turn on to Vreimsida. Park on the plateau next to the river. Follow the road on foot 200m to the crag.


There is room for to cars in front of the craq, but make sure you are clear of the road and parked in the grass.

Coordinates: 59°25'21.3"N 8°54'17.0"E (59.422592, 8.904716)



LEFT SECTION





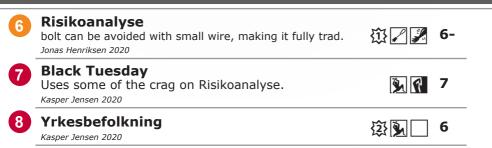
Testamente skrivning
Don`t follow the bolts, follow the climb

Rasmus Thomsen 2020

5+

5 Kalkuleret inverstering 7-





Hallikvirksomhet





RIGHT SECTION



